

Town of Amherst Waterfront Planning



Local Waterfront Revitalization Program (LWRP) December 3, 2018

Meeting Agenda.....

- I. What is an LWRP?
- II. Purpose Why are we doing an LWRP?
- III. What is included in an LWRP?
 - Boundary
 - Outreach Plan
 - Inventory
 - Projects
- IV. What has been done so far?
 - Tours
 - Mapping
- V. Photos of Preliminary LWRP Boundary area
- VI. Questions / Participation Exercise

What is an LWRP?

A program sponsored by the NYS Department of State

A comprehensive land and water use plan that:

Formalizes the community's vision for its waterfront

Provides a structure for
carrying out waterfront projects



LWRP Communities in Western New York

Brant (T)	1988	Grand Island (T)	2006
North Tonawanda (C)	1988	Tonawanda (T)	2008
Lackawanna (C)	1989	Lewiston (V)	2011
Youngstown (V)	1990	Chautauqua Lake Area	2011
Tonawanda (C)	1993		
Newfane (T)	1998	Hamburg (T)	2012
Middleport (V)	2003	Evans (T)	2013
Somerset (T)	2005	Wheatfield (T)	2014

Why are we doing an LWRP?

Purpose of an LWRP

- Identify waterfront projects
- Obtain funding for waterfront projects
- Improve public access to the waterfront
- Address water quality issues
- Provide or upgrade recreational amenities
- Improve aesthetics
- Encourage active or passive recreation
- Assist in fostering improved healthy lifestyles
- Ensure additional level of review for projects within waterfront boundary



Benefits of an Amherst LWRP

> Enable Amherst to make the most of its water resources by:

- Identifying specific projects that address specific needs
- Using the waterfront as a catalyst for revitalization
- Fostering improved healthy lifestyles
- Enhance waterfront areas to beautify the Town
- Enable Amherst residents to know and respect the Town's heritage
- Ensures that all governmental activities (state, federal) must be consistent with an adopted LWRP





Top Three Highest Priorities to be Added, Expanded, or Improved

	Invitation Sample					
Trail and pathway connectivity	30%		23%		19%	72%
Improved park amenities	18%	16%	229	%	55%	
Open space/natural areas	10%	21%	14%	45%		
Aquatic facilities	10% 11%	8%	29%			
New parks	9% 4% 1 0	% 23%				
New or updates to municipal golf courses	7% 5% 7% 18%					
Athletic fields (baseball, soccer, etc.)	4% 6% 5% 15%					
New or updated community/recreation center	5% 6% 149	%				
Racquet sport facilities	5% 4% 11%				(pand/Improv l/Expand/Im	
Athletic courts (basketball, volleyball, etc.)	8%	The second second second			xpand/Impro	Contraction of states
Source: RRC Associates and GreenPlay						RF

ASSOCIATES

Town Recreation & Parks Master Plan ALLOCATION OF \$100

If you had \$100 to spend on parks and recreation facilities, services and/or programs, how would you allocate that \$100 across the following categories?

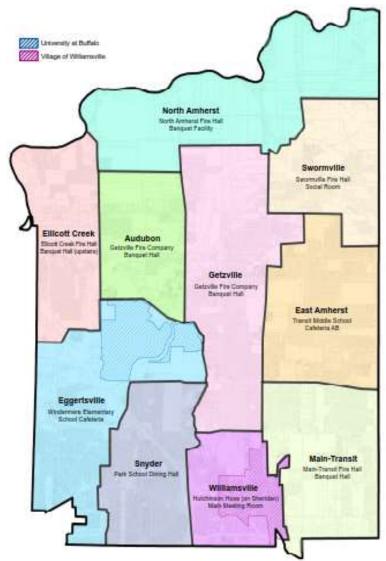




Neighborhood Forums

Spring 2018

- 10 Neighborhood Forums held in April & May 438 participants
- Neighborhoods were derived from Fire District boundaries (see map)
- Gathered comments and input regarding resident likes and desires in their neighborhoods now and for the future
- Other Meetings:
 - Attended 2 ice cream social events at Windermere Elementary & Forest Elementary
 - Held a meeting with 9 YouthWork\$ youth/students to get their thoughts



Neighborhood Forums

Common Themes

If you could change, implement or create ONE THING, what would it be?

(results from all 10 meetings)

- More Bike Paths / Bike Lanes / Trail Connections
- Preserve / Protect Community Character
- Improve Walkability / Bikeability
- Preserve Greenspace and Trees
- More Parks and Recreation & Park Improvements
- Better Pedestrian Safety / Sidewalk Improvements





What's included in an LWRP?

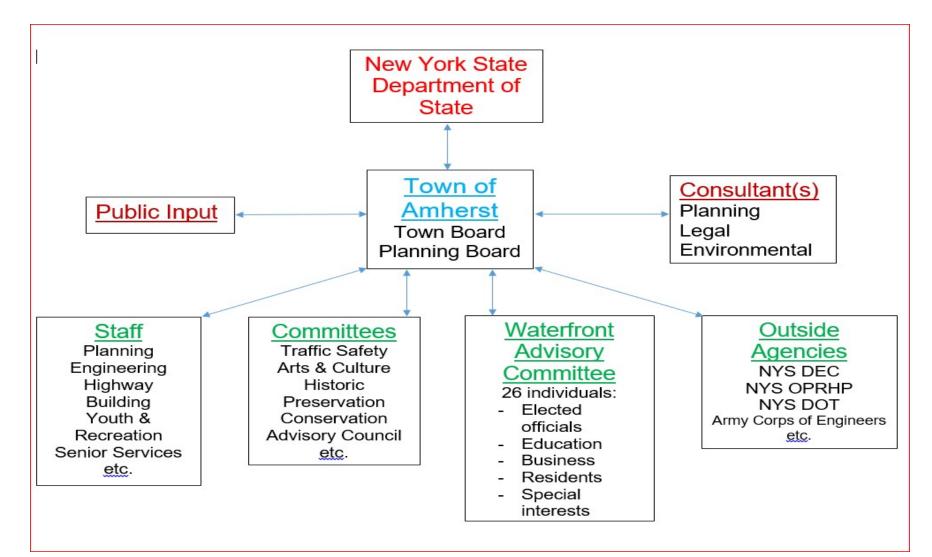
LWRP Report Sections

- **Section 1** Waterfront Revitalization Boundary
 - **Section 2** Inventory & Analysis
 - Section 3 Local Waterfront Revitalization Policies
 - **Section 4** Proposed Land & Water Uses & Proposed Projects
 - Section 5 Techniques for Local Implementation of the Program
 - Section 6Federal and State Actions and ProgramsLikely to Affect Implementation of the LWRP
 - Section 7 Local Commitment and Consultation

LWRP Tasks & Schedule

	LWRP Tasks Estima	ted Completion
v	Task 1 - Project Initiation Meeting	April 2018
٧	Task 2 - Waterfront Advisory Committee	July 2018
	Task 3 - Procurement of Consultant	January 2019
	Task 4 - Consultant Selection & Compliance w/Local Procurement	January 2019
	Task 5 - Subcontract Preparation and Execution	January 2019
٧	Task 6 - Second Project Meeting	November 2018
v	Task 7 - Preparation of Community Outreach Process & Plan	November 2018
v	Task 8 - Draft Sect I - Waterfront Revitalization Area Boundary	December 2018
	Task 9 - Draft Sect II - Inventory and Analysis	December 2018
v	Task 10 - First Public Information Meeting	December 2018
	Task 11 - Draft Sect III - Local Waterfront Revitalization Policies	April 2019
	Task 12 - Draft Sect IV - Proposed Land & Water Uses & Projects	May 2019
	Task 13 - Second Public Information Meeting	May 2019
	Task 14 - Draft Sect V - Techniques for Local Program Implement'n	June 2019
	Task 15 - Draft Sect VI - Fed/State Actions/Programs Affecting LWRP	June 2019
	Task 16 - Draft Sect VII - Local Commitment and Consultation	June 2019
	Task 17 - Determination of Significance & Compliance with SEQRA	June 2019
	Task 18 - Complete Draft LWRP	June 2019
	Task 19 - Third Public Information Meeting	June 2019
	Task 20 - Final LWRP	December 2019
	Task 21 - MWBE Reporting	December 2019
	Task 22 - Project Status Reports	December 2019
	Task 23 - Final Project Summary Report/Measurable Results forms	December 2019

LWRP Roles & Responsibilities



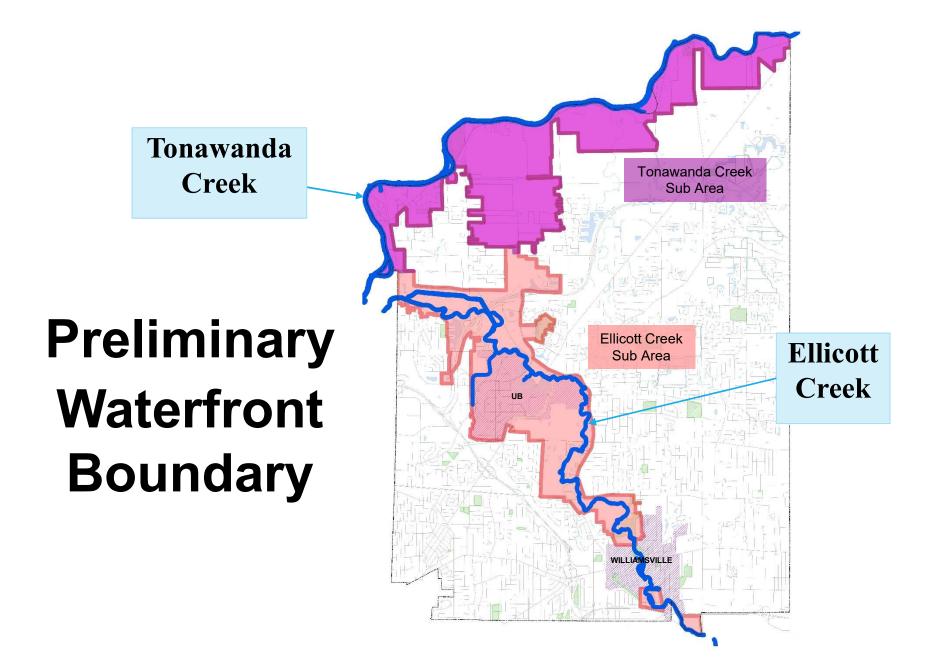
LWRP Preliminary Boundary

LWRP Boundary Criteria

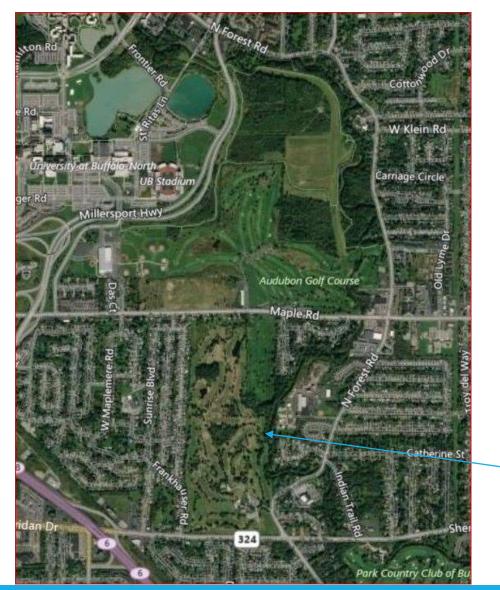
Per NYS Guidebook "Making the Most of Your Waterfront":

- Follow recognizable natural or cultural features such as waterways, streets, and railroads to the greatest extent possible.
- Include land uses that affect or are affected by waterfront issues, problems, and opportunities.
- Include natural and cultural resources with a physical, social, visual, or economic relationship to the waterfront.
- Include waterside boundaries, generally following the waterside boundary of the municipality, which is located either at the water's edge or at a specified distance out from the shoreline into the water.

The purpose of the boundary is to help define your area of study and to ensure that you are covering all of the key features that will help define your waterfront.



"Amherst Central Park"



Ellicott Creek

"Amherst Central Park" Area







Public Outreach

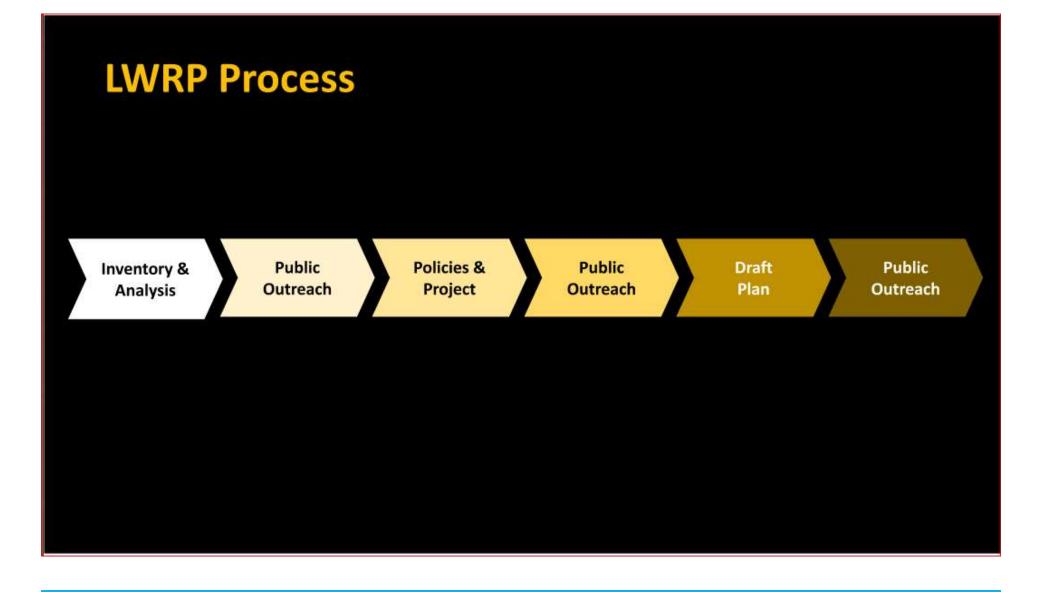




Informational meetings







Inventory

Waterfront Advisory Committee

- Town Staff & the Committee took 5 tours
- Took place August & September 2018
 - Tour 1 Tonawanda Creek (East)
 - Tour 2 Westwood Area
 - Tour 3 Amherst State Park Area
 - Tour 4 UB & Northtown Center
 - Tour 5 Tonawanda Creek (West)
- Town Staff prepared a "Summary of Findings"
- Information will be part of the Inventory Phase

Photograph Citations

- Photo of the WAC Tours 1-5 taken in 2018. Town of Amherst, Jeffrey Szatkowski.
- Photo of the WAC Tours 1-5 taken in 2018. Town of Amherst, Maggie Winship.
- Joseph A. Grande. *Glancing Back. A Pictorial History of Amherst, NY.* 2000.



Inventory Map Data Resources

USDA

USDA Natural Resource Conservation Service -NRCS Gateway Site. https://datagateway.nrcs.usda.gov/

SHPO

Historic Register Sites and Districts.

DOS

NYS Scenic Areas of Statewide Significance NYS Significant Coastal Fish and Wildlife Habitat Areas.

NYS List of Coastal Waterbodies and Designated Inland Waterways.

NYS DOS Office of Planning and Development (Map)

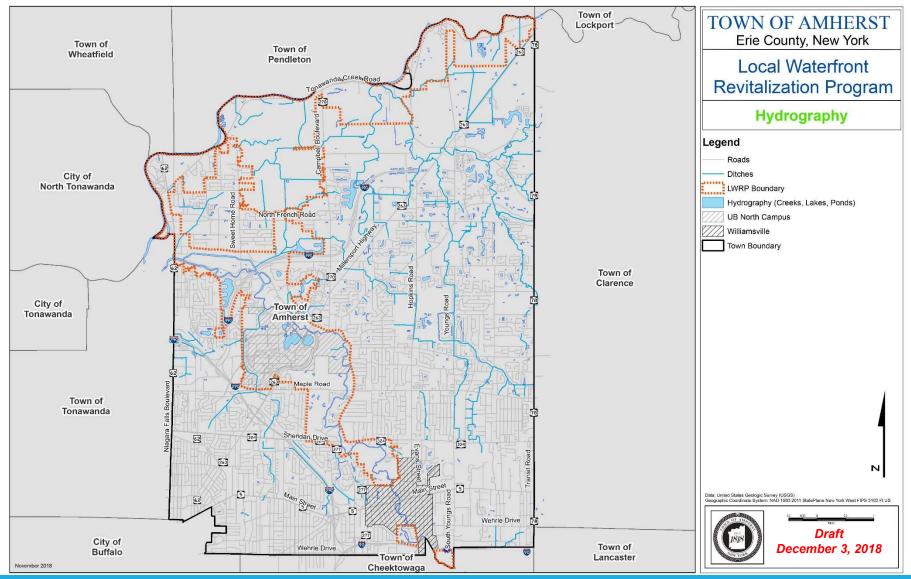
DEC

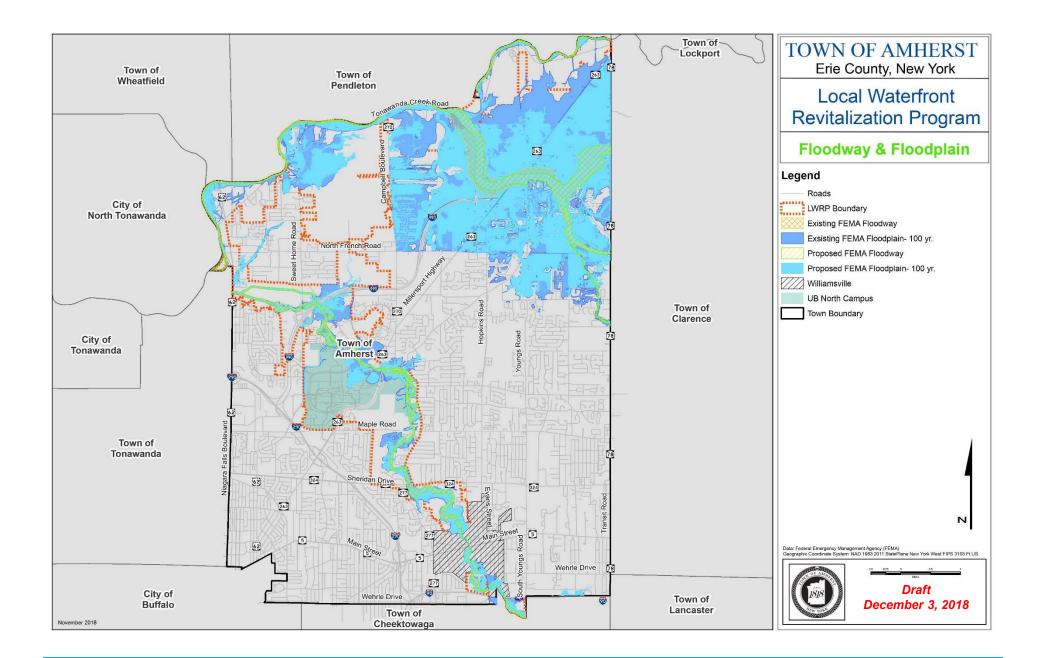
http://www.nysgis.state.ny.us/gisdata Water Quality Classifications Waterbody Inventory/Priority Waterbodies List Critical Environmental Areas in NYS Ecological Zones Boat Launches Public Fishing Natural Heritage Communities Lands and Campgrounds. Roads and Trails Points of Interest

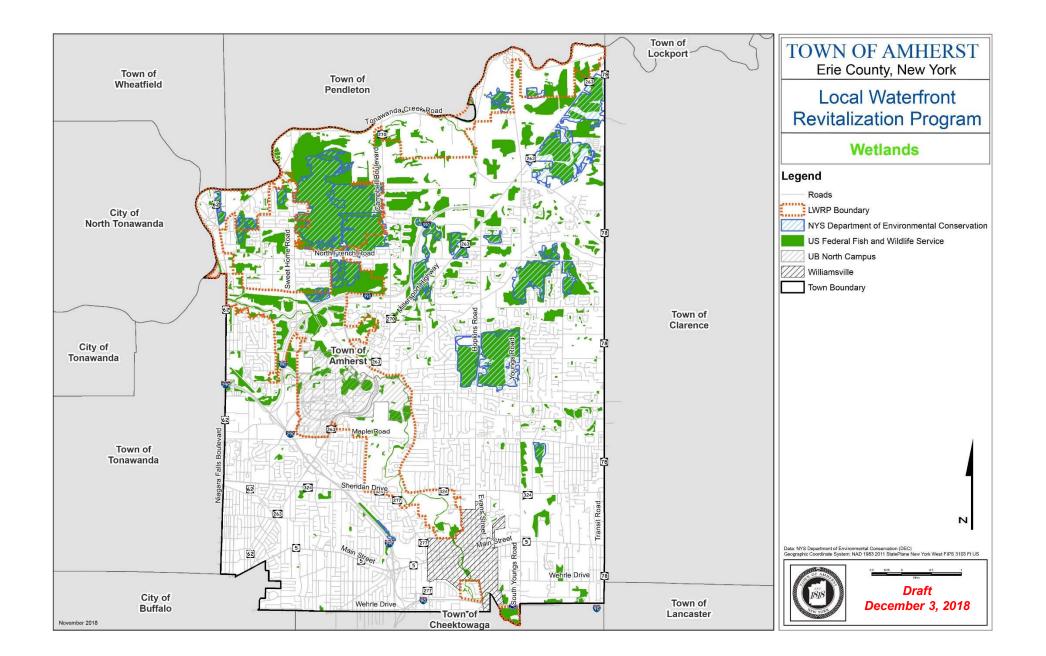
Erie County

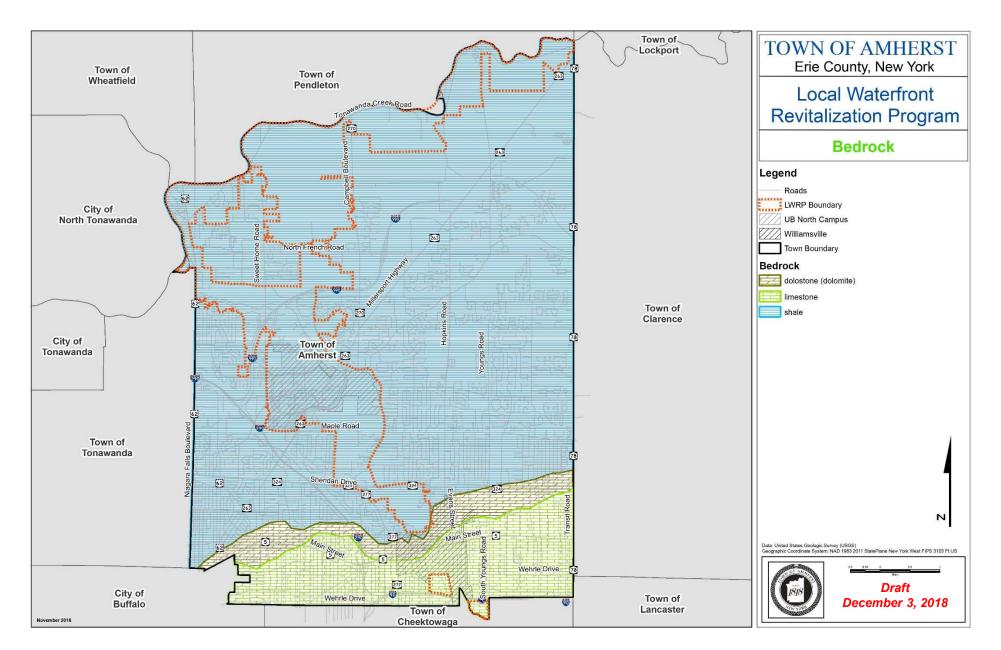
GIS Data - Ellicott Creek Watershed Area Prepared by Lisa Matthies-Wiza, Erie County Office of GIS. Lisa.matthieswiza@erie.gov29-Mar-18

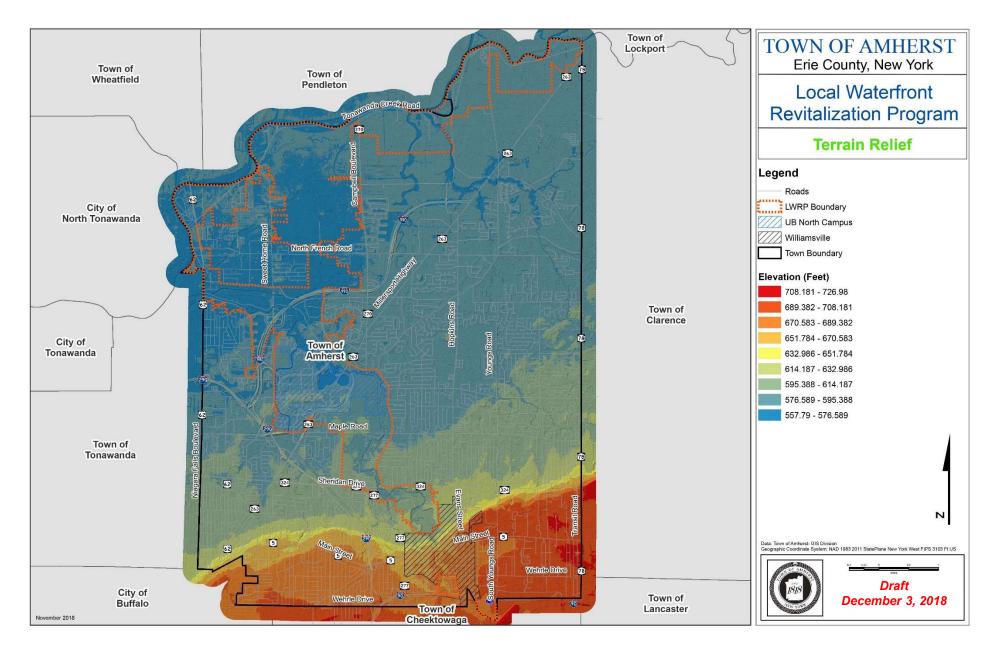
LWRP Inventory Maps

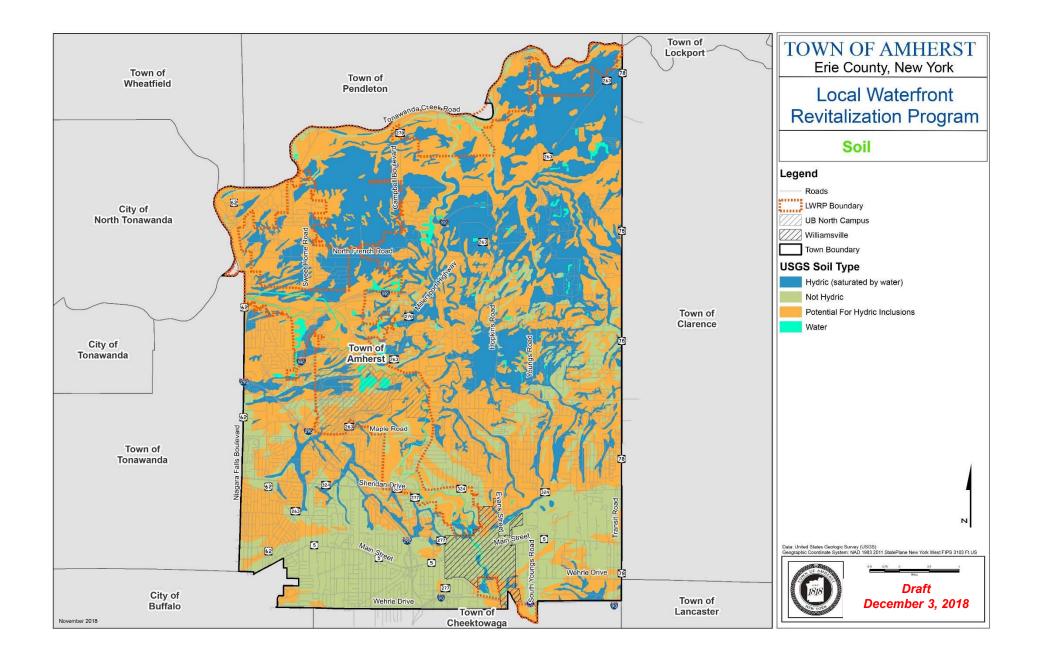


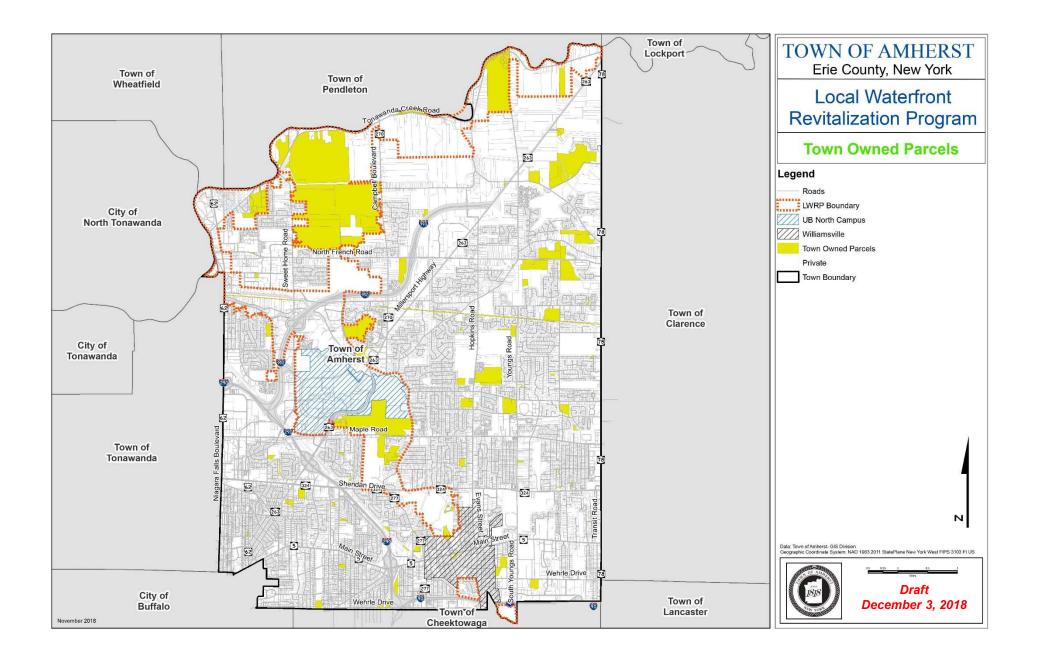












LWRP Area In Pictures

TRAIL TYPES



"FOOTPATH ONLY"



STONE DUST



MULTI-USE ASPHALT TRAILS



Buffalo-Niagara Heritage Village



DETAIL MAP

Access Points to Tonawanda Creek



Oakwood Golf Course




Nine Mile Camping Area & Orbit Drive



Tonawanda Creek Road Character



Spoth Farm



Fisherman's Wharf



Tonawanda Creek



Amherst Marine Center



Private Access to Tonawanda Creek



Tonawanda Creek Road and Pedestrian Conflicts







Veterans Canal Park



Nature View Park





Amherst Wastewater Treatment Facility



Creekwood Park



Evergreen Neighborhood







Tonawanda Creek Road Character



White Chapel Memorial Park



Admiral's Walk



Old Niagara Falls Boulevard




Old Niagara Falls Boulevard



Ellicott Creek Park



Niagara Falls Boulevard



Ellicott Creek Trailway & Niagara Falls Blvd



Ellicott Creek & Niagara Falls Boulevard



Ellicott Creek



Business Park & Trailway Access



Ellicott Creek Trailway



North Forest Road



Bryant Woods



DETAIL MAP

Audubon Parkway (NCD)



Weinberg Campus





UB near the Jewish Community Center



UB & Skinnersville Road



UB & the Newman Center



University Campus





UB & St. Rita's Lane




Millersport Highway Character



UB & John James Audubon Parkway



Northtown Center



North Forest Road Character



North Forest Road & Stahl Road



North Forest Road near Landing Court



North Forest Road & Ellicott Creek Trailway



Ellicott Creek Trailway & Flood Control




Channelized Ellicott Creek



Audubon Golf Course



Par 3 Golf Course



Westwood Existing Building



Westwood Existing Building









DETAIL MAP

Westwood



Westwood



Highway Department



North Forest Road & Ellicott Creek



Park Country Club



Amherst State Park



Amherst State Park & Invasive Species




Former Noll Nature Center



Glen Park



Fisher Pond (Residential Neighborhood)



Lehn Springs (Residential Neighborhood)



DETAIL MAP

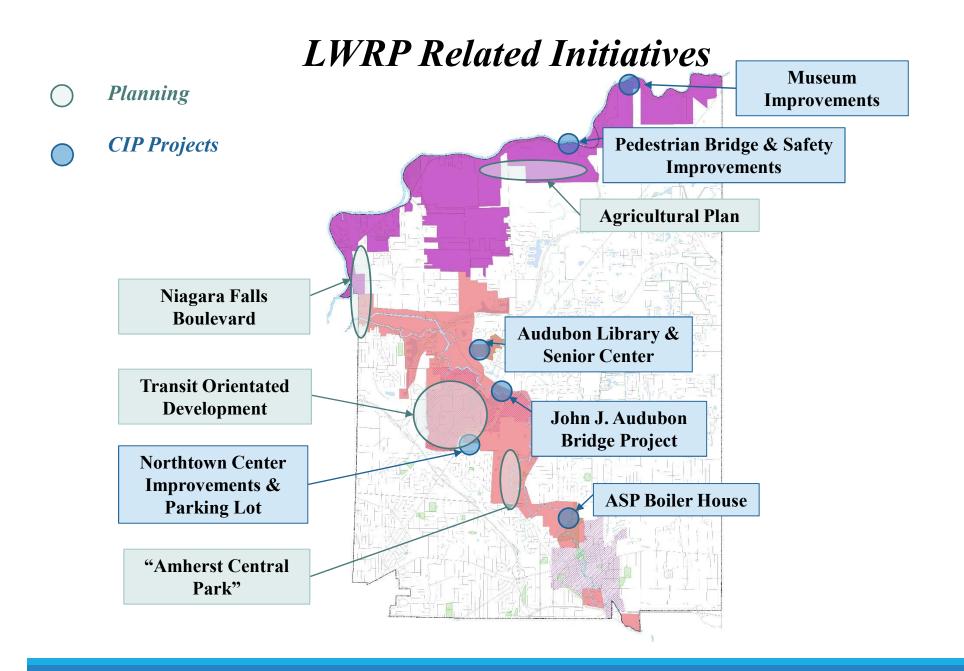
Wehrle Drive & Aero Drive



Aero Drive







WE WANT YOUR FEEDBACK

- 1. Please form <u>Small</u> <u>Groups</u> around the tables
- 2. Provide comments on the **Boundary**
- 3. Town Staff is available to answer <u>Questions</u>
- 4. Fill in a <u>Comment Sheet</u> before you leave or mail / email it

LWRP : Questions to Consider

- Are there currently any waterfront features in Amherst that you value?
- What problems do you see with Amherst's waterfront areas?
- What opportunities exist to enhance the waterfront area?
- What steps could be taken to improve the waterfront area?

- What aspects of the waterfront should be preserved?
- What should be changed?
- What should the waterfront area look like in the future?



Thank you!

For information:

www.amherst.ny.us (keyword: lwrp) Email: lwrp@amherst.ny.us Planning Department: (716) 631-7051