

ACROSS THE BOULEVARD

Connecting Willow Ridge and Parkview

This project is proudly supported in a joint effort by:

Town of Amherst

Town of Tonawanda





Town of Amherst

Town of Tonawanda

Dover, Kohl & Partners

town planning & urban design

Nelson\Nygaard

multimodal transportation planning


G Kellogg

economic analysis

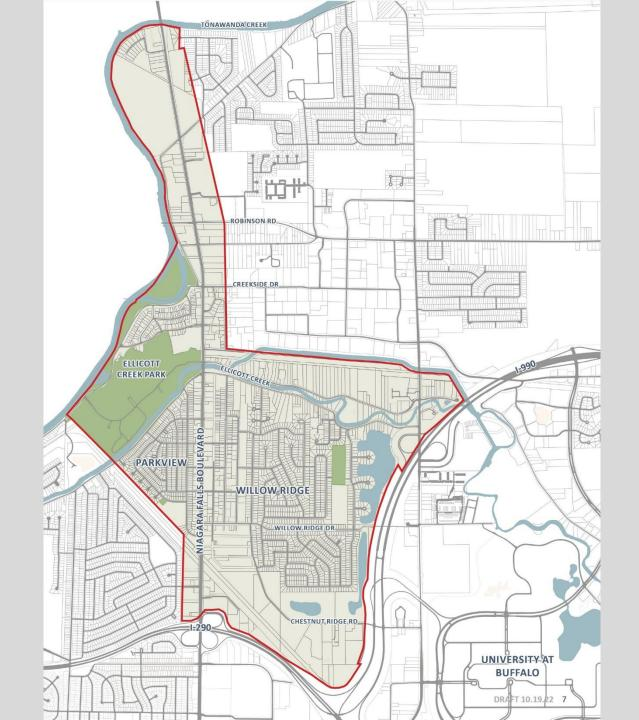
Bergmann

community outreach & public participation



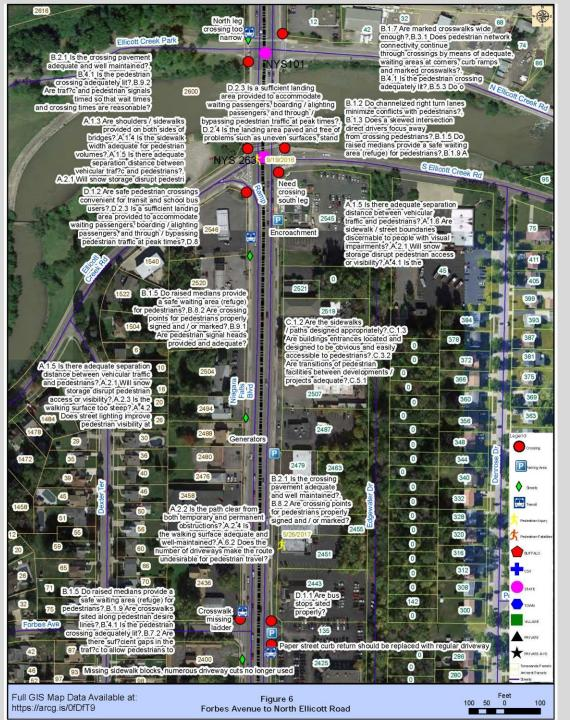



STUDY AREA














"In general, the team found, pedestrians have to Walk too far to get to intersections with signals and crosswalks and they have to Wait too long to cross when they get there. And even for those who do use intersections with crosswalks, some signals don't give people enough time to safely cross the road, which is five or seven lanes wide."

- Stephen T. Watson, 09/25/21 Buffalo News

NYSDOT REPORT

Transportation Project Report

Pedestrian Safety Corridor Evaluation

June 2019

Niagara Falls Boulevard
Project Identification Number (PIN): SESS.17.121

Towns of Amherst and Tonawanda Erie County

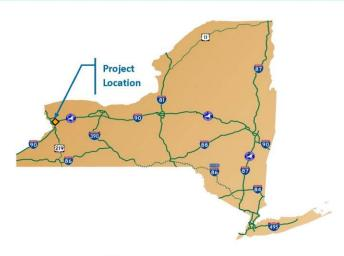






Figure 10: Willow Ridge Drive Intersection Narrowing (Option A)

Table 1 – Niagara Falls Boulevard Roadway Character

Segment Extents	Length (miles)	# of Primary Lanes ¹	Posted Speed Limit	AADT ²	
Kenmore Ave to Cambridge Blvd	0.4	4	35 mph	19,580 ³	
Cambridge Blvd to Eggert Rd	1.1	5	35 mph	19,580 ³	
Eggert Rd to I-290 WB Ramps	1.75	6	40 mph	31,850 ⁴	
I-290 WB Ramps to Willow Ridge Dr	0.5	7	45 mph	43,290 ⁴	
Willow Ridge Dr to Admirals Walk	2.6	5	45 mph	36,000 ³	
Admirals Walk to Erie County line	0.15	4	45 mph	36,000 ³	

¹ Primary travel lanes includes mainline through travel lanes and center two-way left-turn medians, but not turn lanes at intersections

² Average annual daily traffic

³ Data collected by Consultant team for project

⁴ Traffic volume data available from NYSDOT

PROJECT CHARTER



Towns of Amherst & Tonawanda

Willow Ridge/Parkview Action Plan

Project Charter

September 7, 2021

Plan for the Willow Ridge rensive Plans and address by formulating goals and pecific Focal Area Plan for



September 7, 2021

ised by residents lude but are not

icipalities, however ween Amherst and

er operating speeds tivities and various Falls and the City of esign of a four to six

nes

along Niagara Falls levard to adjacent

tock

ifficult to redevelop nd direct adjacency

neighborhoods with

sues due to aging dscaping, and large

ck of coordinated

at encourages active I sustain community the problems and on Plan will address e goals.

veen Amherst and y zoning and design he future vision for

of different forms of

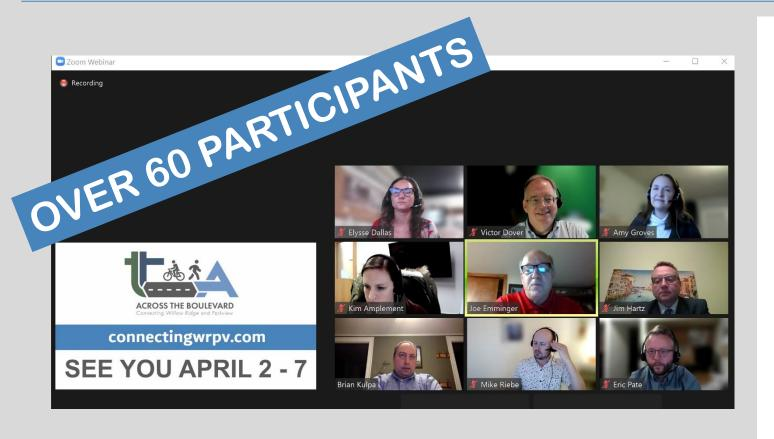
MISSION STATEMENT

"The Towns of Amherst and Tonawanda, along with other stakeholders, aim to create an Action Plan for the Willow Ridge and Parkview neighborhoods to address various problems and opportunities to improve connectivity, recreation, building maintenance and pedestrian safety.

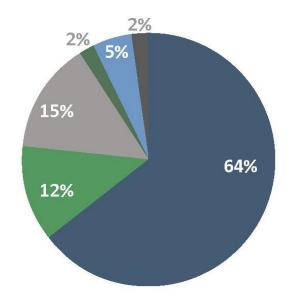
The Plan will serve as a guiding document to portray residents' future vision of the area.

The Towns will employ the Action Plan to update Comprehensive Plan policies, create new goals and objectives, and utilize implementation strategies to create a more vibrant, connected and safe inter-municipal community."

COMMUNITY KICK-OFF



What is your primary interest / top priority to be included in the Action Plan?



- Redesign Niagara Falls Boulevard
- Improve neighborhood / regional parks
- Connect Trails Network
- Economic development / expand commercial businesses
- Enhance neighborhood design
- More housing choices

COMMUNITY HANDS-ON DESIGN





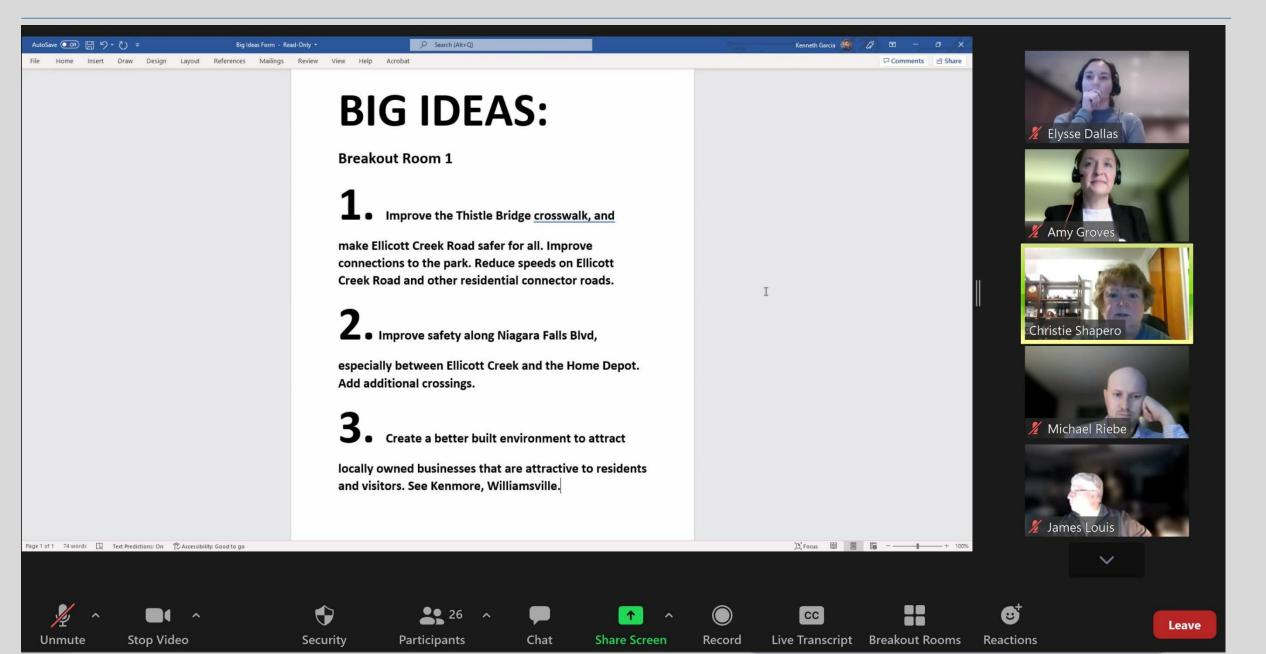
BUS TOUR








COMMUNITY HANDS-ON DESIGN



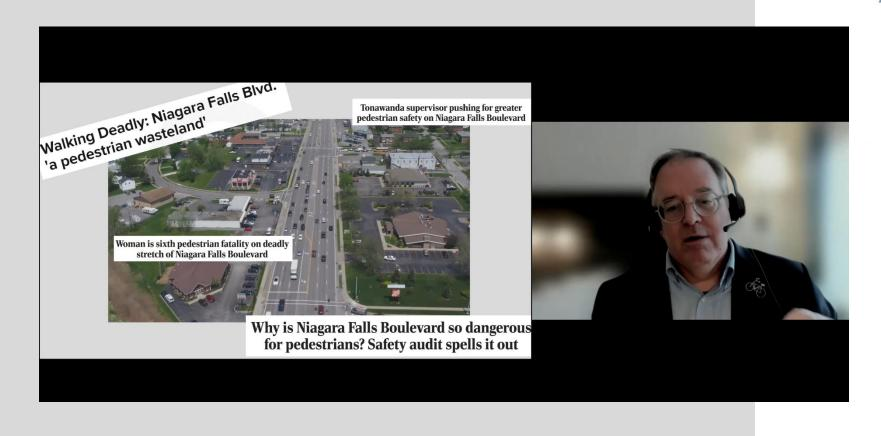
DESIGN STUDIO



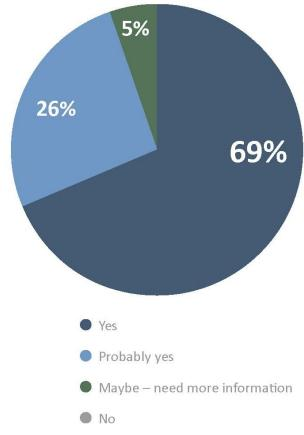
studio meetings:

- University at Buffalo
- Chamber of Commerce / AIDA
- Parks & Trails (towns, county, GBNRTC)
- Transportation agencies
- Corridor businesses
- Community groups


WORK-IN-PROGRESS PRESENTATION




Based on what you heard tonight, is the Action Plan on the right track?



COMMUNITY REVIEW DRAFT





ACTION PLAN:

make it safe

connect

refresh

				Timeframe										
Action #	Description				Mid-term	Long-term	Responsible Party / Partners		tential ng Sou	rce	Page #			
Make it Safe														
S-1	, , ,													
S-1.1	Draft and adopt a joint resolution be priority on safety over speed, serving county, and state levels.	Х			Town of Amherst, Town of Tonawa- nda	Town	n Budge	t						
S-2	Improve Signal Spacing: Add	pacing: Add Signals at Additional Intersections												
S-2.1	Coordinate with NYSDOT on intersec Forbes Avenue, Thistle Avenue, Fara, conduct traffic signal warrants evalu or full vehicular signal); ensure pede HAWK signals include additional indi installing the new crossing; impleme study results.	gut Avenue, an ation for new s strian demand uced pedestria	d Dexter Terrace; ignal types (HAWK warrants for n demand from	х	х		Town of Amherst, Town of Tonawan- da, NYSDOT	State grants, Town Budget						
	Continue implementation of Redects							Tin	ofra	me	7			
S-2.2	recommendations by partnering wit management policy for the corridor leading pedestrian intervals at all sig constructing a new signal near the C Niagara Falls Boulevard / Forbes Ave S-2.1).	nanagement policy for the corridor ading pedestrian intervals at all sig # onstructing a new signal near the C iagara Falls Boulevard / Forbes Ave			Description Jimefra			Mid-term	Long-term	Responsible Party / Partners	Potential Funding Source	Page #		
		Connect												
	Submit a letter of interest to Greater	C-1	Emphasize Pla	cemal	king a	nd W	alkable Connection	ns Rathe	r than	Park	ing			38
S-2.3	Transportation Council (GBNRTC) Sm Boulevard to be considered for Smal Arterial (SEMA), Smart Corridor pilo with new technology.	C-1.1		ne Proje	use regulations and policy documents to be e Project Charter and vision in the WRPV Action X p R-1, R-2)							Town of Amherst, Town of Tonawa- nda	Town Budget	
S-3	Rethink Speed Management:	C-2	Establish a Network of Trails										38	
S-3.1	Re-design Niagara Falls Boulevard to increase safety (narrow travel lanes, posted speed of 40mph. (See also st	C-2.1	Update the Town of Amherst's policy documents, including the Local Waterfront Revitalization Plan and Recreation and Parks Master Plan, and the Town of Tonawanda Complete Streets Network to include recommended on- and off-street trail connections (see Trails Network map, page 39). Town of Amherst, Town of Tonawanda								Town Budget			
S-3.2	Partner with NYSDOT to synchronize Niagara Falls Boulevard to new tech better regulate and monitor traffic fl		Pursue grants / funding opportunities and implement components of the trails network. Town of Amherst, Town of Tonawanda, Erie County, GBN-RTC								Town Budget, grants, LWRP			
		C-3	Retrofit Streets to Expand Pedestrian + Bike Infrastructure											40
		C-3.1	Pursue design and engineering plans/studies (su scoping, traffic impact analysis, and designate fu for recommended neighborhood street improve pedestrian and bike connections (Chestnut Ridge Drive and Joe McCarthy Drive).				esignate funding resou et improvements to im	rces) prove	х	х		Town of Amherst	Town budget, grants	
		C-3.2	Implement bike in Terrace to provide				McCarthy Drive and D to the Boulevard.	exter	х	Х		Town of Amherst, Town of Tonawa- nda	Town budget, grants	
			I Implement nodes	trian ar	مالما ام	imara	uamanta an Chastnut I	lidao				Town of		

COMMUNITY REVIEW OF THE DRAFT PLAN



"Thank you for this study.

I love where I live and look forward to any improvements to make it feel less commercial and more people-centric."

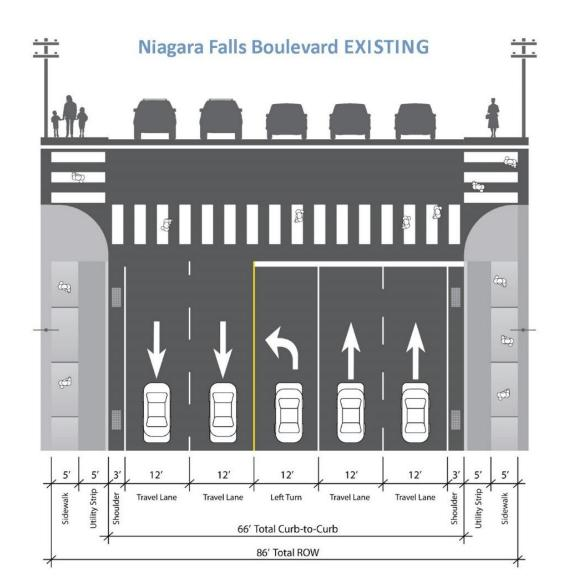
"Love the idea to have the bike path separated away from the thru traffic."


- Draft report available for review November/December 2022
- Community presentation at Sweet Home Middle School on March 8, 2023
- Online surveys on charrette work-in-progress and the draft plan report

make it safe: actions

- 1. Adopt a Joint Resolution: Safety is the Highest Priority for the Boulevard
- 2. Improve Signal Spacing: Add Signals at Additional Intersections
- 3. Rethink Speed Management: Balance Design Speed with Posted Speed
- 4. Reconfigure Niagara Falls Boulevard into a Multi-Modal Corridor
- 5. Access Management: Consolidate Medians and Driveways

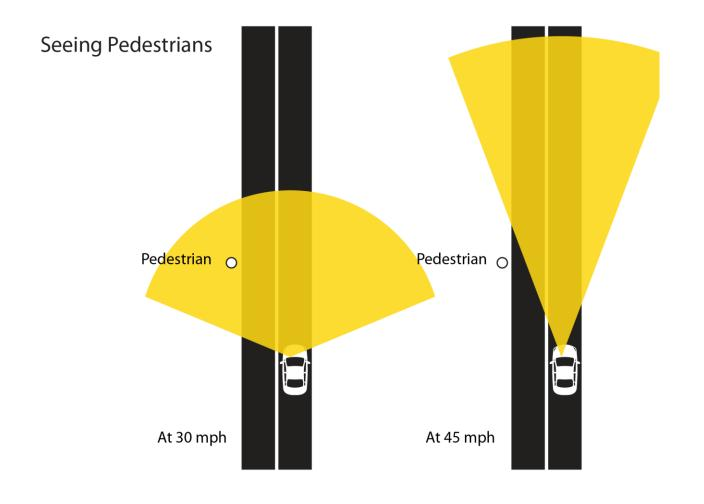
Street Configuration (north of Willow Ridge Drive)





Speed Management

IMPACTS OF VEHICLE SPEED



THE EFFECT OF **VEHICLE SPEED** ON PEDESTRIAN FATALITIES



5% chance of pedestrian fatality



45% chance of pedestrian fatality

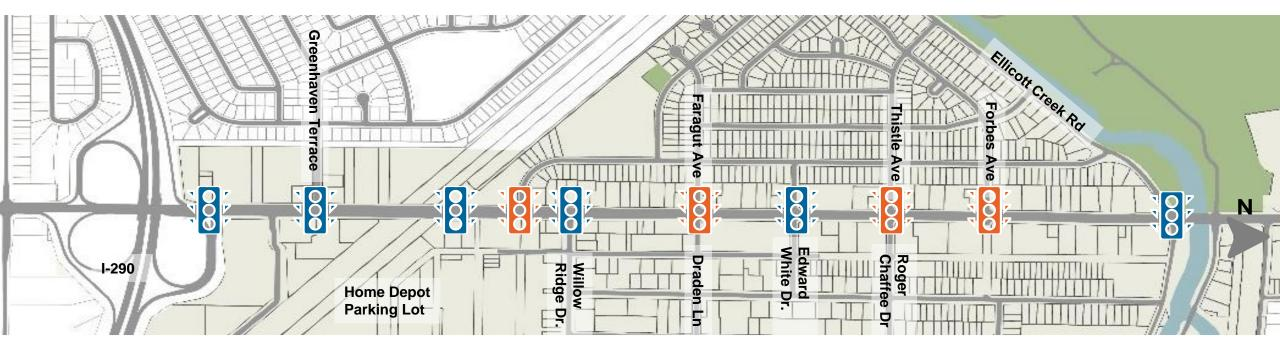


65% chance of pedestrian fatality



Source: Killing Speed and Saving Lives, UK Dept. of Transportation, London, England. See also Limpert, Rudolph. Motor Vehicle Accident Reconstruction and Cause Analysis. Fourth Edition. Charlottesville, VA. The Michie Company, 1994, p. 663.

Signalized Intersection Spacing



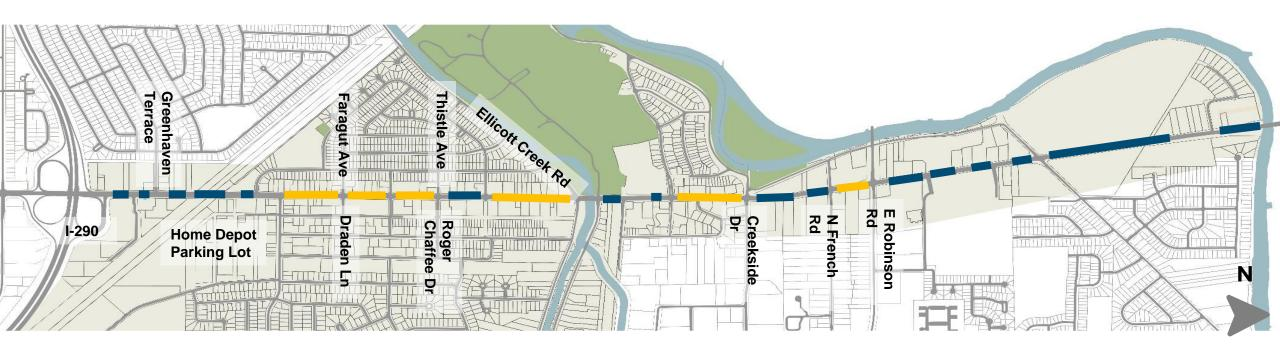
- One existing crossing opportunity between Willow Ridge and S Ellicott Creek (> 1/4 mile and 1/2 mile between crossings)
- New signal could be HAWK in some locations
- Time corridor for 35 mph (30 mph would be even better)
- Improved pedestrian walk times







Potential Median Locations

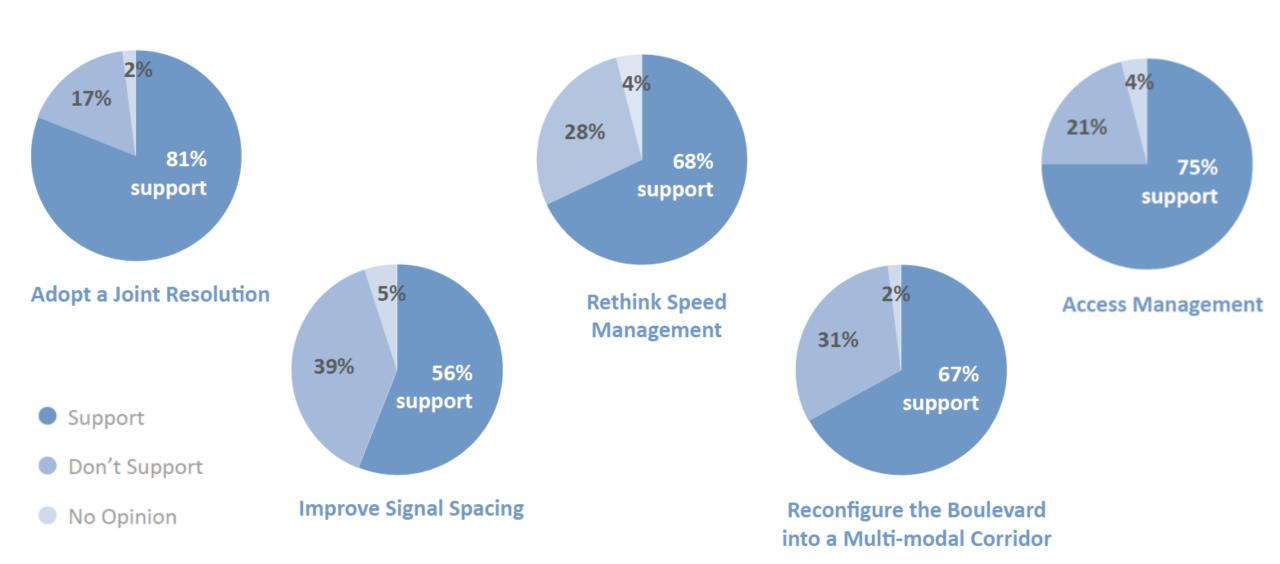


Potential Existing Median Opportunities

Median Opportunity with further driveway consolidation/property coordination

connectingwrpv.com

ONLINE SURVEY: Do you support the MAKE IT SAFE Action Steps?

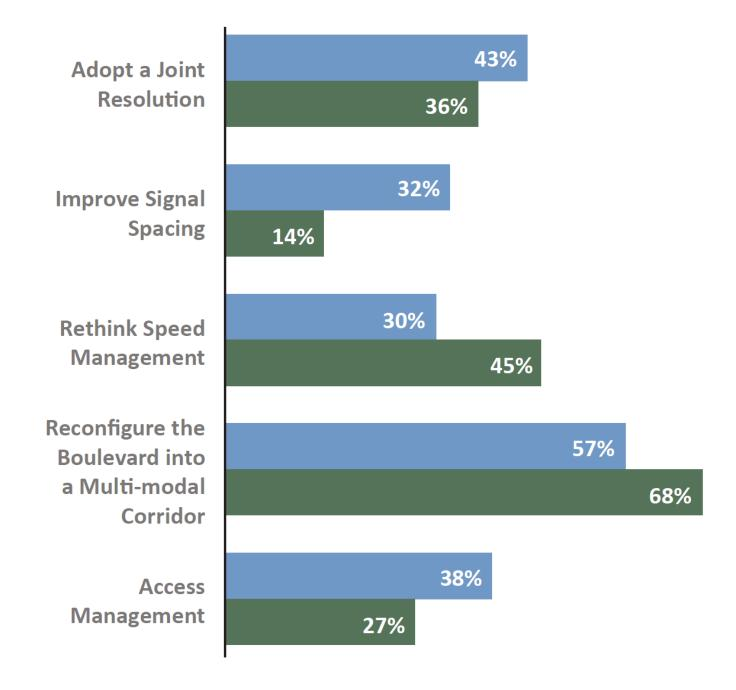


ONLINE & IN-PERSON SURVEY:

Select the top two MAKE IT SAFE
Action Steps you feel should be of highest priority

Online Survey

In-person Meeting



connect: actions

- Emphasize Placemaking and Walkable Connections Rather than Parking
- 2. Establish a Network of Trails
- 3. Retrofit Streets to Expand Pedestrian + Bike Infrastructure
- 4. Capitalize on the Creek and Trail as a Great Address
- 5. Improve Connections to Ellicott Creek Park

Trails Network



Existing Trails

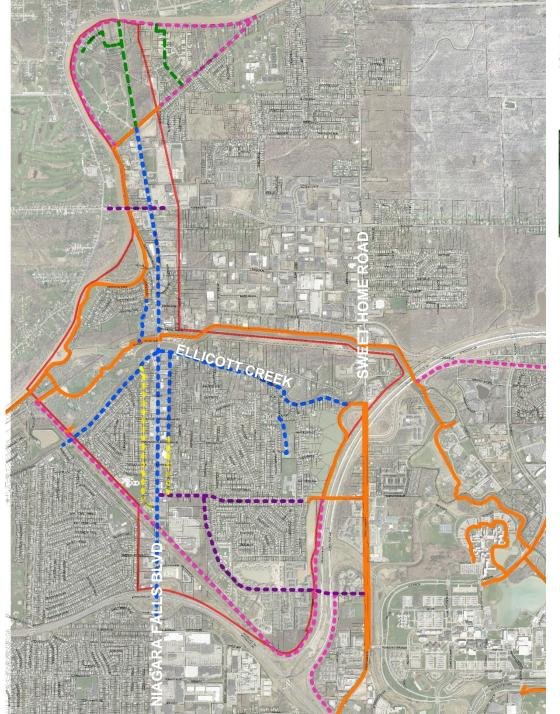
Planned On-Street


Planned Off-Street

Proposed On-Street

Proposed Off-Street

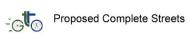
Proposed Bike Blvd.















ONLINE SURVEY: Rank the following trail connections in order of importance to you:

Trail connections identified in existing planning documents.

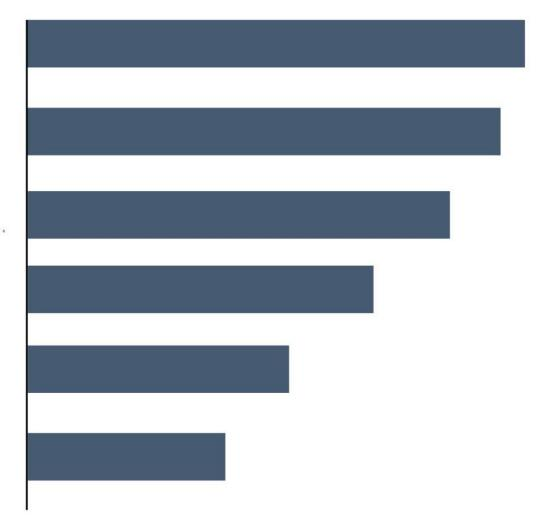
An off-street trail parallel to Ellicott Creek Rd for access to the park.

Bike Facilities parallel to the blvd for safe and comfortable N/S connections.

Connections to the University for students and faculty.

Use the utility easement to connect Parkview and Willow Ridge.

An on-street facility at Robinson Rd going across the blvd/creek to N. Tonawanda



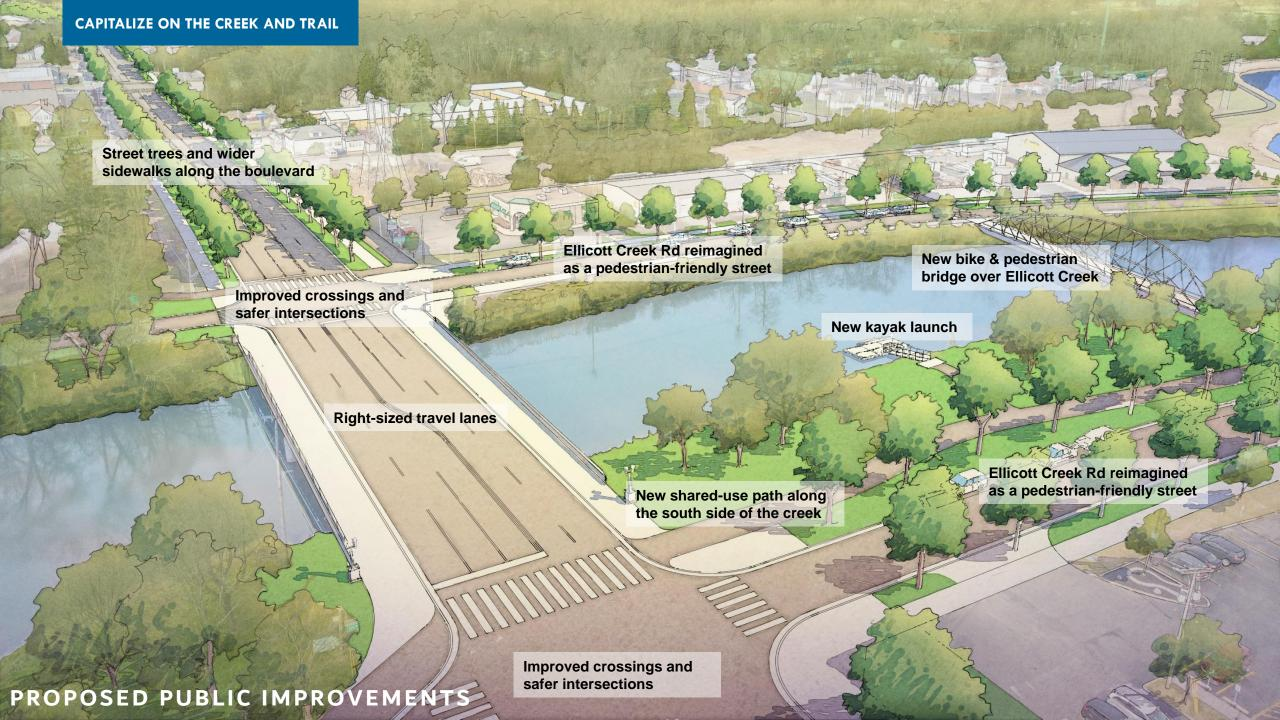



connectingwrpv.com


Nov/Dec 2022



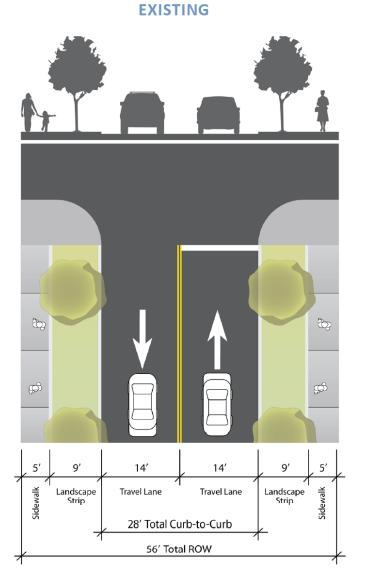




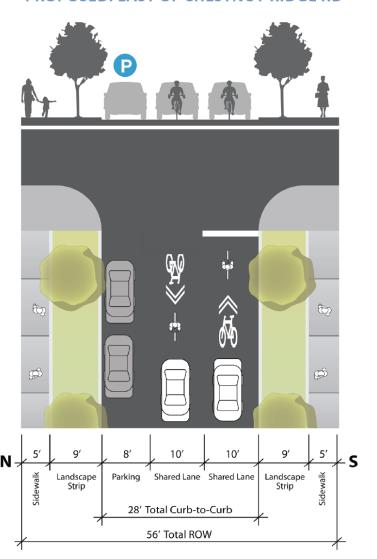




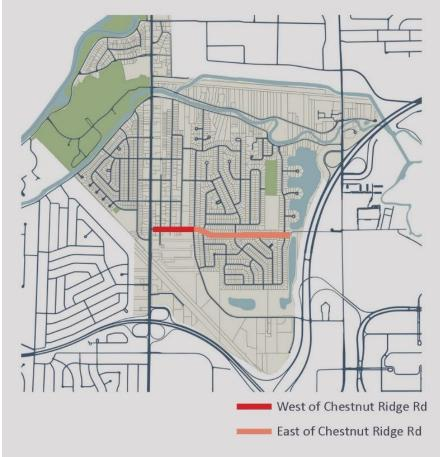
Willow Ridge Drive



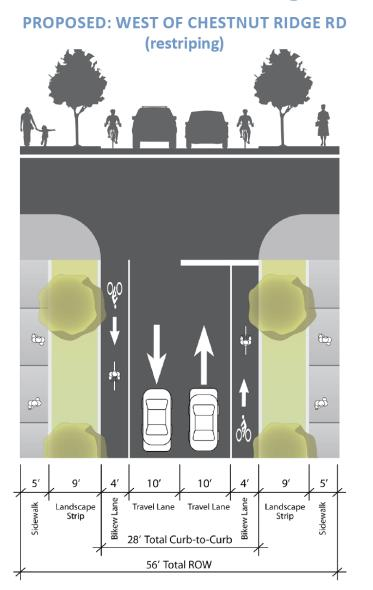
PROPOSED: EAST OF CHESTNUT RIDGE RD

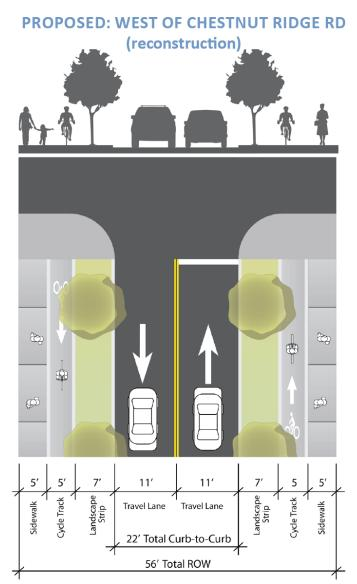






Willow Ridge Drive

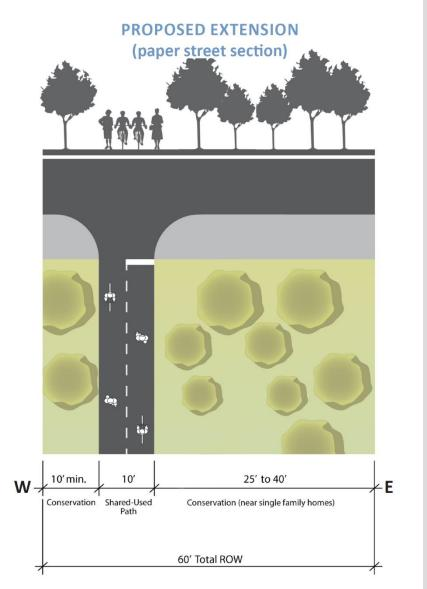






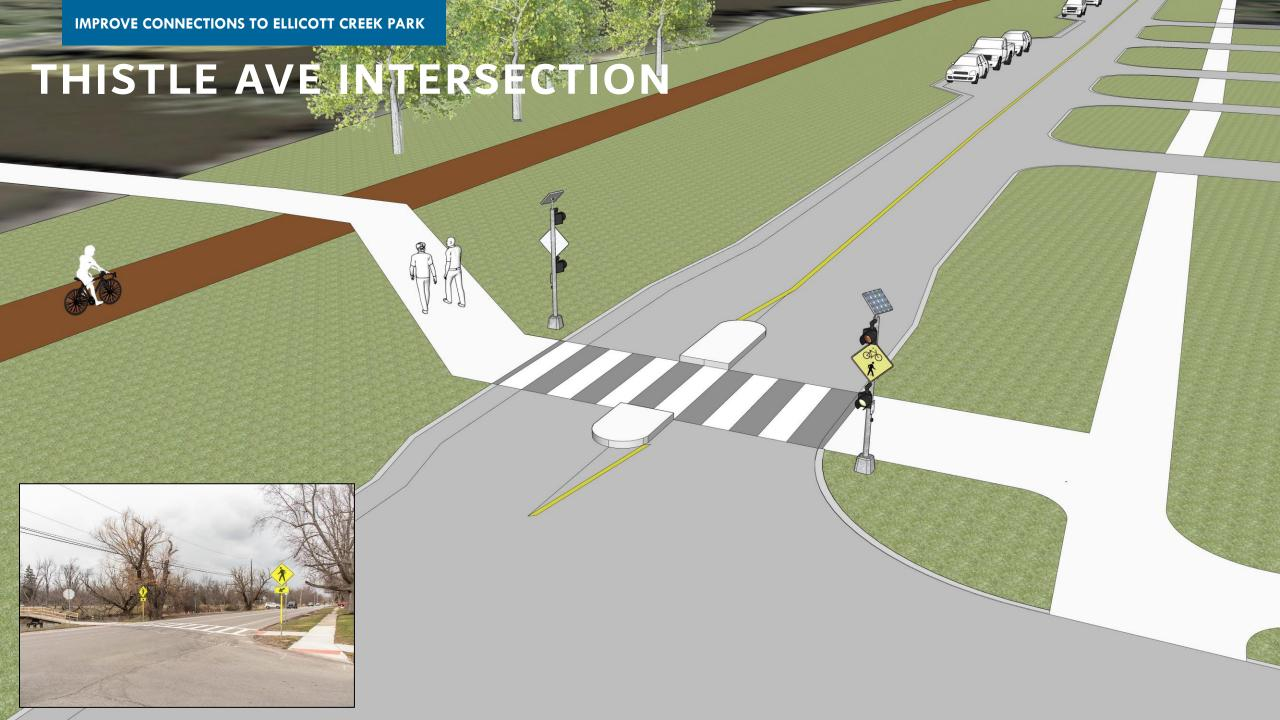


Joe McCarthy Drive



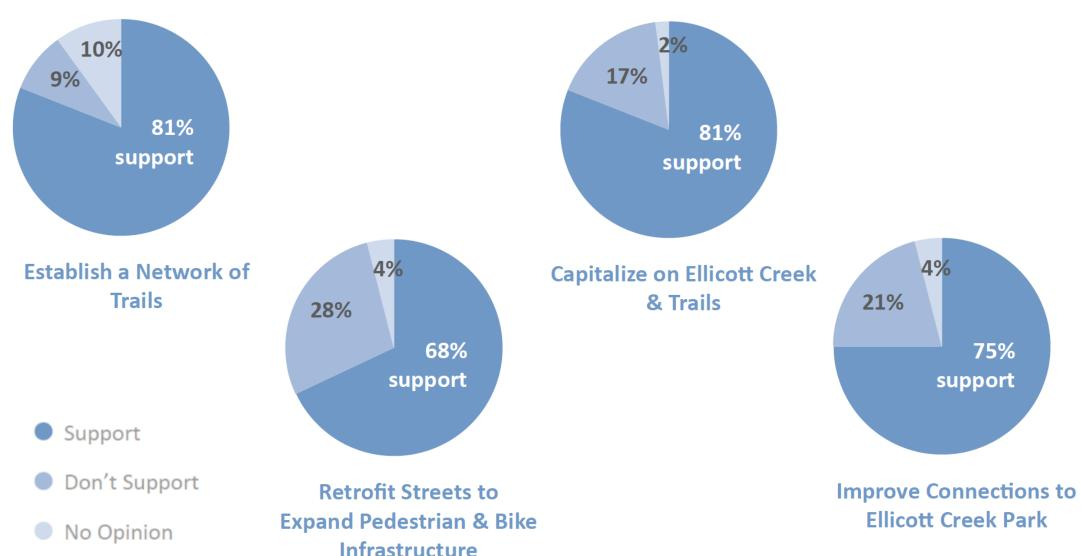






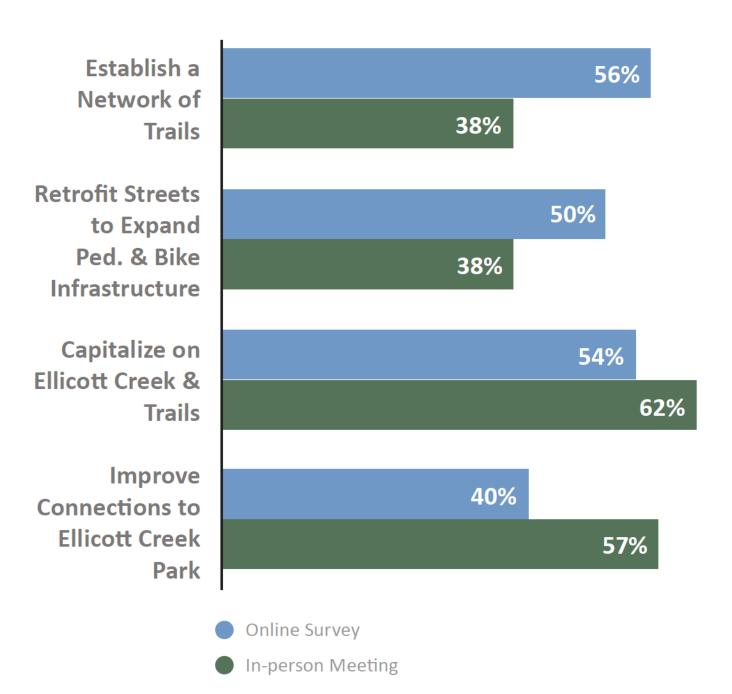
connectingwrpv.com

ONLINE SURVEY: Do you support the CONNECT Action Steps?



ONLINE & IN-PERSON SURVEY:

Select the top two CONNECT
Action Steps you feel should be of highest priority

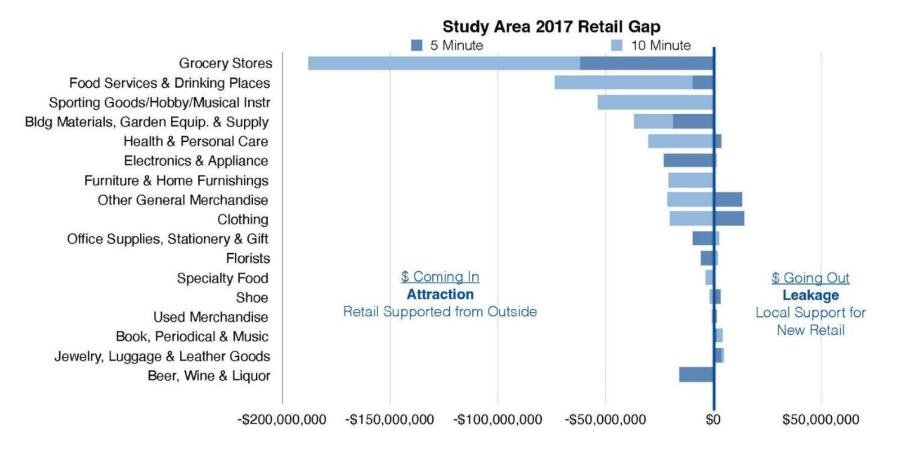


refresh: actions

- 1. Actively Support Investment and Remove Impediments
- Adopt Mixed-Use Ordinances Along Niagara Falls Boulevard
- Identify Market Opportunities and Attract Investors




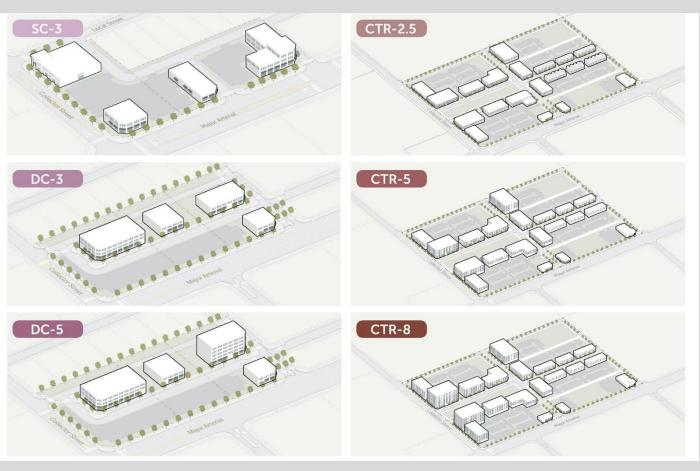
"Retail Gap" Analysis



...the data suggests that in most categories, the area and local population are well-served, with businesses along the corridor attracting sales from within the study area and farther away.


Retail targeted to unique experiences not found today (such as shops clustered in walkable neighborhood centers) could fill an unmet need.





MIXED USE DISTRICTS CODE: RETROFIT

SAMPLE SITE: CREEKSIDE NEIGHBORHOOD





- Old Niagara Falls Boulevard is realigned to follow the water, creating a regularly-shaped parcel.
- 2 The entrance to the Bark Park is formalized.
- A new public green space can be used for community gatherings.
- On-street parking on Old Niagara
 Falls Boulevard and Creekside Drive
 (including angled parking near the
 entrance) provides Bark Park parking.
- Mixed-use buildings front the new public space; some businesses could be oriented to dog-friendly uses.
- A variety of housing types, including attached townhouse and apartments over shops are possible; parking for residents is to the rear of buildings.











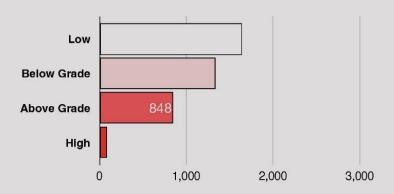




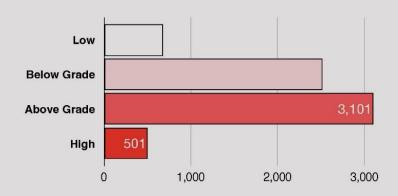


Potential Development Analysis

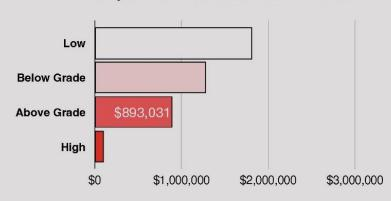
GB/C New Residential Units



Deep Corridor New Residential Units



GB/C Net New Town Tax Revenue



Deep Corridor Net New Town Tax Revenue

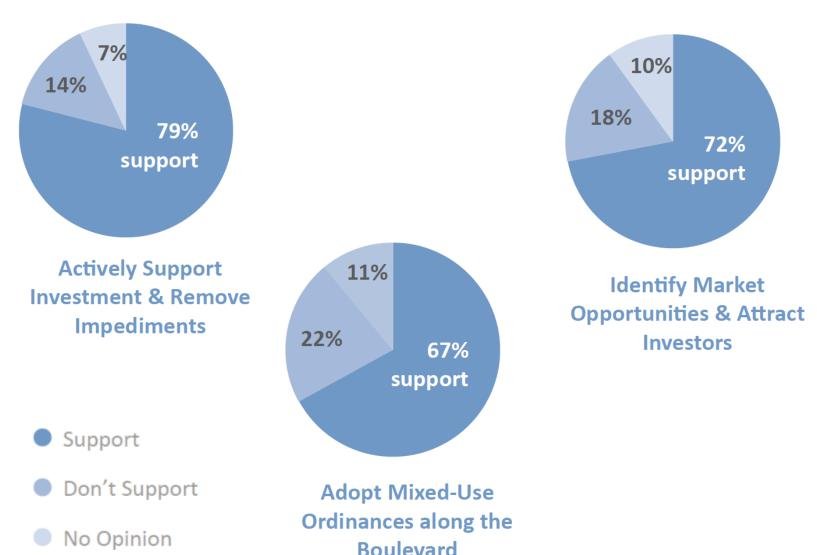




The Potential Development analysis assumed one floor of commercial/retail with two floors of apartments above.

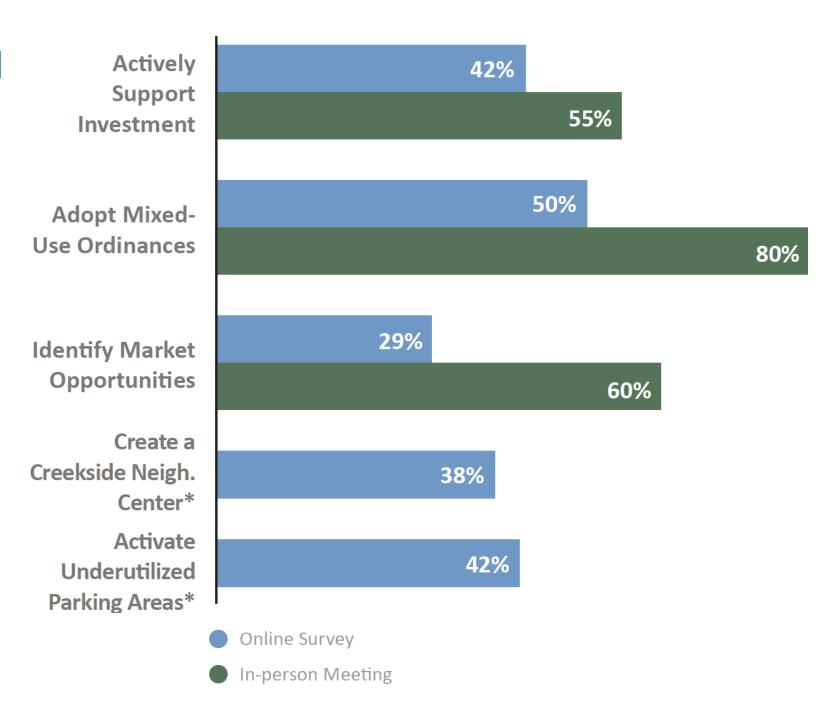
connectingwrpv.com

ONLINE SURVEY: Do you support the REFRESH Action Steps?



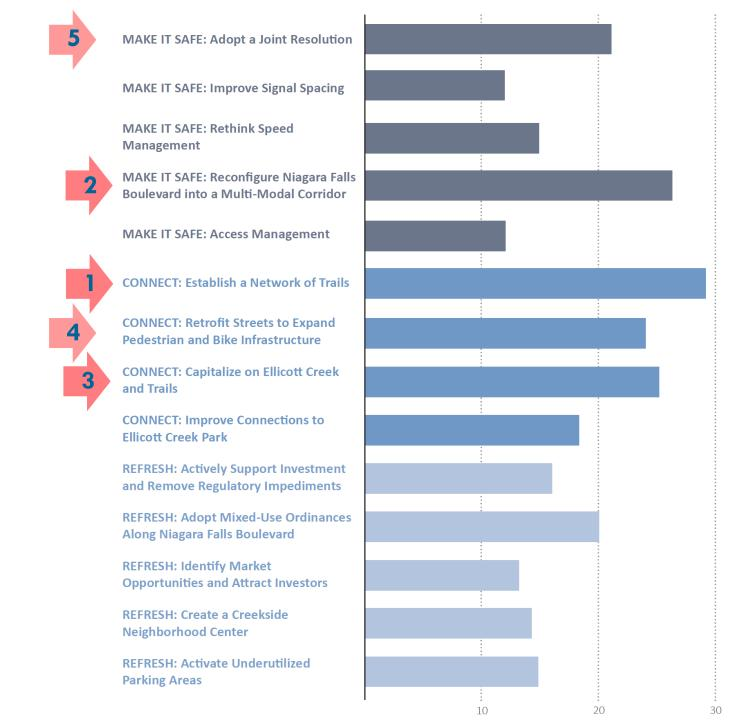
ONLINE & IN-PERSON SURVEY:

Select the top two
REFRESH
Action Steps you
feel should be of
highest priority



ONLINE SURVEY:

Overall, what are the top five actions that should be of highest priority?



What are the top five actions that should be of highest priority?

- 1. CONNECT: Establish a Network of Trails
- 2. MAKE IT SAFE: Reconfigure Niagara Falls Boulevard into a Multi-Modal Corridor
- 3. CONNECT: Capitalize on Ellicott Creek and Trails
- 4. CONNECT: Retrofit Streets to Expand Pedestrian and Bike Infrastructure
- 5. MAKE IT SAFE: Adopt a Joint Resolution



connectingwrpv.com

thank you!